

# JINDABYNE

The ultimate adventurer's playground, Jindabyne is a popular holiday destination year-round. Its proximity to Kosciuszko National Park and the major ski resorts of New South Wales make it an ideal stop. During winter, ski or ride the alpine mountains at Thredbo, Perisher or Charlotte Pass enjoying all the winter season has to offer. Explore the area in the summer when locals and tourists alike take to boating and watersports on Lake Jindabyne, mountain biking, fishing and nature-filled walking tracks.



### Explore Kosciuszko National Park all year round

Conserving our parks, culture and heritage

Charlotte Pass | Perisher | Selwyn | Thredbo

If you're planning to drive into Kosciuszko National Park you must have a valid NSW National Parks pass for your vehicle. During normal operating hours, you can buy a day pass or multi-day pass from vehicle entry stations, local NPWS visitor centres, the Thredbo Visitor Centre or the NPWS Perisher Valley Office.

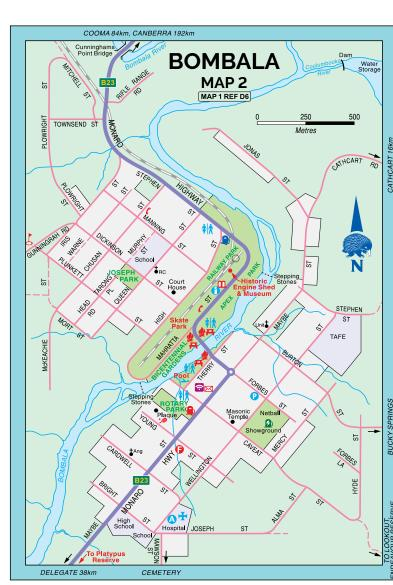
Annual passes can be purchased online at pass.nationalparks.nsw.gov.au

Call the National Parks and Wildlife Service Contact Centre on 1300 072 757 (1300 PARKS).



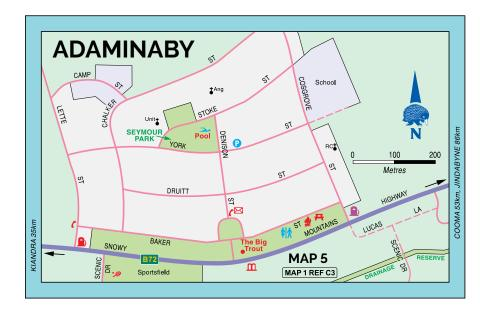
## BOMBALA

Bombala lies on the banks of the Bombala River in the southern part of the Snowy Monaro region. The town is easily accessible from the snowfields or the south coast. Brimming with local farmlands and waterways, it is home to the local platypus population. Explore the old-growth trees in the South East Forest National Park, or take a walk through the town of historic buildings. Keen anglers can try their hand at trout fishing in the rivers surrounding the area.





## **ADAMINABY**



Adaminaby is the home of the Big Trout, hailing anglers year-round for ample fishing in the historic Lake Eucumbene. The town of Adaminaby has a rich history. It was relocated in 1956, earning it both an old and new township. Travel from Adaminaby to ski, ride or toboggan at Selwyn Snow Resort. Kosciuszko National Park is located on its doorstep, making Adaminaby the ideal base to explore the region and all it has to offer.



# COOMA

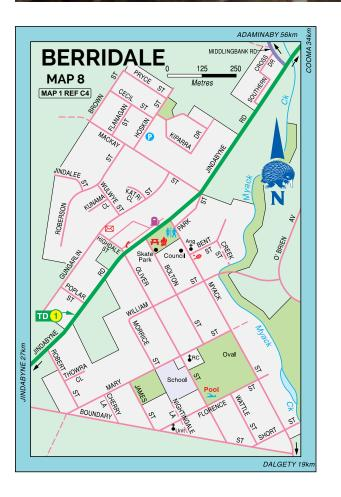
Capital of the Snowy Mountains, Cooma is the largest town in the region and is located on the Monaro Highway one hour from Canberra and Jindabyne. Cooma is set amongst the beautiful rolling Monaro Plains and legendary rivers.

Cooma is the home of Snowy Hydro. When construction of the Snowy Mountains Scheme commenced in 1949, Cooma grew into a multicultural hub. Find out about the past, present and future of the mighty Snowy Scheme, Snowy Hydro and renewables at the Snowy Hydro Discovery Centre.

Cooma has a great range of cafes and restaurants to enjoy, art galleries, museums and town walks. Visit the Cooma Visitor Centre to discover local must-do activities.

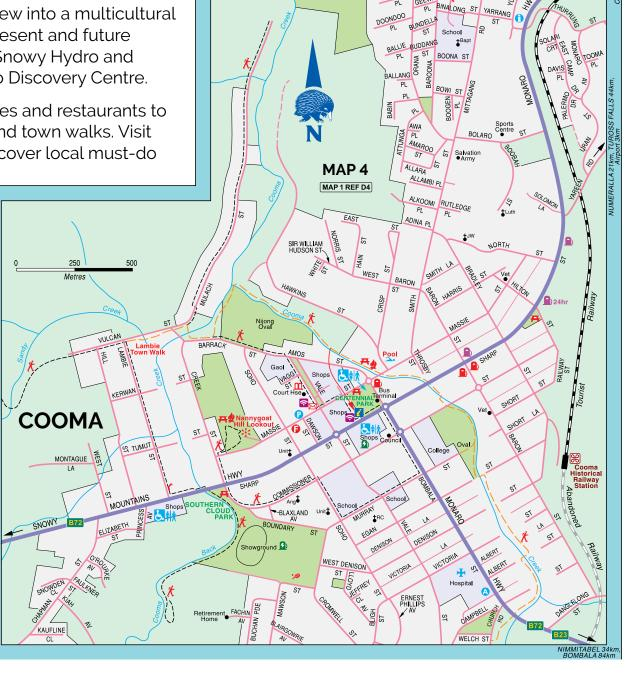






# BERRIDALE

Berridale is located in the heart of the Snowy Mountains, nestled between Cooma and Jindabyne. Set amongst a scenic landscape characterised by unique granite boulder outcrops, it is a haven for photographers. The poplar-lined main street welcomes visitors into a charming village as they explore their way around the alpine region.



#### **Stay safe on the roads**

The Snowy Mountains are a unique part of Australia to visit. Stop, play and discover all the local towns when visiting the area. The region has a lot to offer, so take your time and have regular

When travelling through the Snowy Mountains be aware of the diverse landscape. The roads are narrow and the weather can change without warning. Please be patient while driving and consider where the best and safest places are to stop. Trucks will be travelling on the roads, so be patient with them as they will pull over in designated truck bays and let you pass safely.

During winter, you may be required to carry and/or fit wheel chains to your vehicle depending on weather conditions. Check the regulations before you travel to ensure you are prepared for the road conditions. Please note roads may be closed at any time with short notice during inclement weather and winter road regulations are enforceable by authorities.



# Travel safely

**snowy** hydro

SNOWY MONARO

Monaro Highway Cooma NSW 2630 +61 2 6453 2888 snowyhydro.com.au 119 Sharp Street, Cooma NSW 2630 1800 636 525

SNOWY MOUNTAINS REGION



# So much TO SEE AND DO

#### Tour the Snowy Monaro Region

#### Adaminaby

- » Accommodation & camping
- » The Big Trout
- » Fishing & watersports
- » Local cafes & restaurants
- » Snowy Scheme Museum

#### **Berridale**

- » Accommodation & camping
- » Local cafes & boutiques
- » Local wineries

#### **Bombala**

- » Accommodation & camping
- » Historic walks, displays & museums
- » Local cafes & restaurants
- » Platypus Country Visitors Information Centre
- » Platypus reserve & viewing platform
- » South East Forests National Park

#### <sup>D3</sup> Bredbo

- » Accommodation & camping
- » Cafes & restaurants
- » Historic Bredbo Inn
- » The Big Poplar

#### Charlotte Pass Resort

- » Australia's only snow-bound resort
- » Full ski resort facilities during winter
- » Oversnow transport
- » Restaurants & cafes
- » Scenic chairlift rides
- » Snow gums boardwalk & lookout

#### Cooma

- » Accommodation & camping
- » Boutiques & shopping precinct
- » Cafes & restaurants
- » Cooma Historical Railway Station
- » Cooma Visitor Centre
- » Historic town walks & museums
- » Local galleries & art workshops
- » Mt Gladstone MTB park & lookout
- » Private Gardens of the Monaro tours
- » Snowy Hydro Discovery Centre & Cafe

#### **B5** Crackenback

- » Boutique accommodation & dining
- » Horse riding
- » Ski Tube Station
- » Lake Crackenback Resort & Day Spa

### <sup>c5</sup> Dalgety

- » Accommodation & camping
- » Brewery
- » Dalgety historic walk & bridge over the Snowy River
- » Historic Buckley's Crossing Hotel
- » Platypus spotting

#### Delegate

- » Accommodation & riverside camping
- » Cafes & eateries
- » Early settlers hut
- » Historic town walk
- » Local art galleries

#### **Eucumbene**

- » Accommodation & camping
- » Boat ramps & lake access
- » Fishing charters & fly fishing guides
- » Lake Eucumbene & dam wall

#### Jindabyne

- » Accommodation & camping
- » Brewery & bars
- » Cafes & restaurants
- » Helicopter flights & hot air balloon rides
- » Lake watersports
- » Local boutiques, galleries & shops
- » Mountain biking
- » NPWS Snowy Region Visitor Information Centre
- » Town & lake foreshore walks

#### Kosciuszko National Park

- » Boutique accommodation & camping
- » Fishing, hiking & horse riding
- » Historic huts & homesteads
- » Kiandra historic precinct» Mt Kosciuszko
- » Wildflowers & native fauna
- » Yarrangobilly Caves & thermal pool

#### P Nimmitabel

- » Cafes & boutique shops
- » Historic Geldmacher Mill & town walk
- » The Nimmity Bell

#### Perisher Resort

- » Après ski & entertainment
- » Cafes & restaurants
- » Full resort facilities in winter
- » On-snow accommodation

#### Selwyn Snow Resort

- » Day-tripper snow resort
- » Full ski and snowboard resort facilities
- » Food & beverage facilities
- » Toboggan park

#### **Thredbo Resort**

- » Boutique accommodation & camping
- » Cafes & restaurants
- » Fly fishing tours, hiking & walking trails
- » Gondola rides
- » Mt Kosciuszko
- » Thredbo Ski Museum
- » Village activities, leisure centre& boutiques
- » Year-round resort activities

